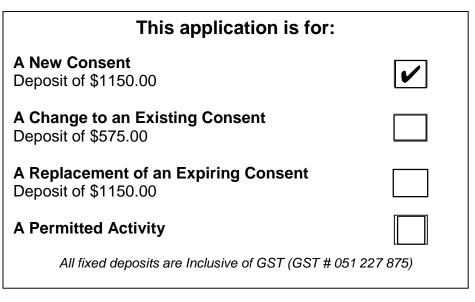




Previous Consent No.	
Charge No.	
Client No.	
Consent No.	

# Administration Form 'A'



Please note: if your consent is notified additional deposits are required, We will advise you if your application will be notified once assessed

## **INSTRUCTIONS: PLEASE READ**

- 1. An application must consist of an Administration Form 'A' and Form 'B' (Technical information relevant to the type of activity being applied for).
- 2. If you have any questions please contact Council's Consents Advisor, Annette Brosnan on 06 833 8090, or email: annette@hbrc.govt.nz
- 3. Your deposit must accompany your application.
- 4. Fill in all fields or write not applicable if appropriate.
- 5. Post, Email or deliver the application along with any other supporting information and the required deposit to: Consents Advisor, Hawke's Bay Regional Council, Private Bag 6006, NAPIER 4142. 159 Dalton Street, Napier or
- 6. For payments via online banking, please email the Consent Advisor with the applicant's name, postal address and ask for a payment reference,
  - a. Account BNZ 02 0700 030 2819 00
- 7. Please note, as Council does not create invoices for application deposit, this sheet can be used in lieu of an Invoice, GST information found in top box
- 8. Maps, GPS coordinates, Legal descriptions and existing consent information can be found using councils online map/ consents portal at hbrc.govt.nz (bottom of home page)
- 9. Ensure you have signed the form and included/arranged for payment of the deposit before submitting.

## **1.** Administration Details

1.1	Existing Consent number or NA/New consent For replacement of expiring consents, do you agree that your application can be proces					
	any time before the current expiry date: Yes					
1.2	No. of consent applications:  Single Consent	Multiple Consents				
1.3	3 Type of Resource Consent(s) being applied for:					
	□       Bore Permit       □       Water Permit         ☑       Discharge Permit       □       Discharge from on-s         □       Other       Coastal Permits	Land Use Permit site Waste Water Systems to land				
1.4	Applicant Details:					
	Who will the consent be issued to (The Applicant):         Private Person(s)       Company         Company Name       Hastings District Council	Trust				
	Trust/Partnership Name					
NB*	For Trusts & Partnerships, the full legal names of all is an applicant).	trustees/partners are required (each party				
	The Full legal name of the Private Person(s)/Trustee/Partners Applicant 1					
	Applicant 2 (if applicable)					
	Applicant 3 (if applicable)					
1.5	Main Contact Person Craig Thew, Asset Manag	ger				
1.6	Applicant's Postal address	•				
	Private Bag 9002	Bus. (06) 871 5000				
	Hastings District Council	Mob				
		E-mail craigt@hdc.govt.nz				
	1100					
1.7	Address for service. This is a consultant or othe behalf - leave blank if not applicable.	r person handling the application on your				
	Name Janeen Kydd-Smith	Telephone Pvt.				
	Address Sage Planning HB Ltd	Bus				
	68 Dickens Street, Civic Court	Mob. 021 511 833				
	Napier	E-mail janeen@sageplanning.co.nz				
	Post Code: 4110					

Who is the final invoice (bill) to be sent to? 

The Address for service 
The Applicant

### 2. SITE DETAILS

# 2.1 Property Owner's Name & Address Telephone Pvt. (06) 875 0611 ☑ Same as Applicant (skip to next question) Bus. AND land owned by the Gordon family at 466 Mob. Clifton Road (see attached CTs) E-mail ajgordon@xtra.co.nz

- 2.2 **Location of Activity** (The Street Address of the property) Clifton Reserve and 466 Clifton Road, Clifton
- 2.3 Map reference (NZMG Easting and Northing) W21 2853619, 6166128-2854053, 6166138
- 2.4
   Do you have an existing resource consents on this property?
   Yes ☑ No □

   If yes, consent ID no(s).
   CL130209E, CL130210D, Cl130211C, CL130212M, CL130213O
- 2.5 Legal Description of Property(s) at site of take/discharge (Lot and DP number) Lot 1-9 DP27414 and Lot 3 Deeds Plan 915

Sec 7 Blk II Kidnapper SD and Sec 10 Blk V Clive SD

- 2.6 For water takes: Legal Description of Property(s) at site of use
- 2.7 **Please provide a site map** clearly showing points where the activity will occur. A Google map or HBRC Map (from hbrc.govt.nz) is acceptable.

#### 3. PROPERTY OWNERSHIP

Is the Applicant the owner of all properties that this application applies to	? Yes 🛛 No 🗹
If Ye	es, move onto Q4
If No, have you discussed the application with the property owner(s)?	Yes 🗹 No 🗌
Have the owner(s) given their approval for the application?	Yes 🛛 No 🗆

If yes, have the owners fill in the approvals section below:

To be completed by the <b>Property Owner – Only if different from applicant:</b> An application to undertake an activity on your property is being made. Please confirm your approval for the activity to occur on your property by signing below. Please ensur you have reviewed forms A & B and/or any attached AEE document.				
Signature of Property owner:				
Name: Please print full name of person who signed above.	Date:			
Should you have any questions with regards to the g legal implications, please contact the Council				

#### 4. GENERAL INFORMATION

#### 4.2 Costs of Debt Recovery

It is agreed by the consent holder that it is a term of the granting of this resource consent that all costs incurred by the Council for, and incidental to, the collection of any debt relating to this resource consent, whether as an individual or as a member of a group, and charged under s36 of the Resource Management Act, shall be borne by the consent holder as a debt due to the Council, and for that purpose the Council reserves the right to produce this document in support of any claim for recovery.

#### 4.3 Information held by Hawke's Bay Regional Council

Please note that all information collected and held by the Hawke's Bay Regional Council is public information under section 2 of the Local Government Official Information and Meetings Act 1987 (LGOIMA), as such any and all information may be requested by a third party. Access to information held by Council is administered in accordance with LOGIMA and the Privacy Act 1993. If you have any concerns over the disclosure of any aspect of your consent or personal/property details, either in person or electronically, you must raise your concern in writing to The Council and detail what "good reason" you believe there is for withholding information pursuant to section 7 of LGOIMA. Council will assess your request and advise you of any decision made. Please note that no person has the right of veto over any information held by Council. Council intends for all information it holds, submitted without a request for nondisclosure (as above), to be public, and accessible to any persons who requests it pursuant to LGOIMA. If you require more information on the situations that information may be provided, please contact the Councils Consents Advisor

#### 4.4 Additional Information Required

You must also complete a relevant Form 'B' – Assessment of Environmental Effects, and attach to this Form A before submitting.

Please indicate the total number of additional documents attached to this application:

Relevant Form B:	Required
Separate AEE document(s):	or NA 🗆
Map(s):	Required
Other:	or NA 🗌

#### 4.5 Applicants Signature

To be completed by the Applicant: Application is hereby made for the consent(s) detailed in both forms A & B and any attached additional information. I have read, understood and agree to the information provided in this application. All information provided is true and correct.			
Signature of applicant or authorised agent:			

A deposit must accompany the application. The application will not be processed until the deposit is received. Additional costs will be charged when the final cost of processing is known



## COMPUTER FREEHOLD REGISTER UNDER LAND TRANSFER ACT 1952

Search Copy



IdentifierHBK4/320Land Registration DistrictHawkes BayDate Issued24 August 1984

Prior References HB99/280

110/3/200	
Estate	Fee Simple
Area	11.5722 hectares more or less
Legal Description	Section 7 Block II Kidnapper Survey District and Section 10 Block V Clive Survey District
Purpose	Reserve for recreation purposes
<b>Proprietors</b> Hastings District Co	puncil

#### Interests

Appurtenant hereto are water rights created by Transfer 66625 (affects part)

Subject to a right of way and sewage and drainage rights over part created by Transfer 66625 (affects part formerly Lot 1 DP 6509)

SUBJECT TO THE RESERVES ACT 1977

459768.1 Notice that the Hawke's Bay County Council has issued a building permit pursuant to Section 641A(2) of the Local Government Act 1974 in respect of a building on the within land - 17.3.1986 at 2.18 pm

472163.1 Notice that the Hawke's Bay County Council has issued a building permit pursuant to Section 641A(2) of the Local Government Act 1974 in respect of a building on the within land - 27.1.1987 at 2.24 pm

488213.1 Notice that the Hawke's Bay County Council has issued a building permit pursuant to Section 641A(2) of the Local Government Act 1974 in respect of a building on the within land - 4.2.1988 at 10.46 am

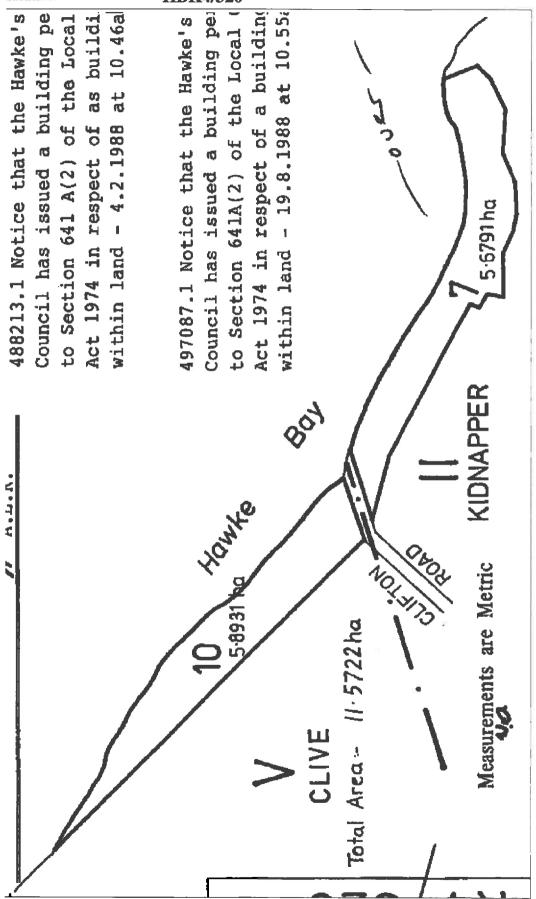
497087.1 Notice that the Hawke's Bay County Council has issued a building permit pursuant to Section 641A(2) of the Local Government Act 1974 in respect of a building on the within land - 19.8.1988 at 10.55 am

532971.4 Partial Surrender of the right of way and sewer rights created by Transfer 66625 - 2.8.1990 at 1.34 pm

539516.1 Notice that the Hastings District Council has issued a building permit pursuant to Section 641A(2) of the Local Government Act 1974 in respect of a building on the within land - 23.11.1990 at 9.38 am

5334206.1 Certificate that a building consent has been issued in respect of a building on the land that is described in Section 36(2) Building Act 1991 - 5.9.2002 at 9:00 am

Identifier





## COMPUTER FREEHOLD REGISTER UNDER LAND TRANSFER ACT 1952

Search Copy



IdentifierHBW4/33Land Registration DistrictHawkes BayDate Issued18 March 1999

Prior References HBM4/867

Estate	Fee Simple
	*
Area	628.3290 hectares more or less
Legal Description	Lot 1-9 Deposited Plan 27414 and Lot 3
	Deeds Plan 915
	Deeus Fian 915

#### **Proprietors**

Angus John Gordon, Dinah Annette Gordon, Stephen Alexander Greer and SRHB 2012 Trustee Company Limited

#### Interests

Subject to a right of way and to water and grazing rights created by Conveyance 66287 (affects part Lot 3 Deeds Plan 915)

Appurtenant hereto is a right of way and sewer right created by Transfer 66625

Appurtenant hereto is a right of way and a right to erect gate or gates and water rights created by Transfer 71609

Subject to a right water right over part created by Transfer 66625

Subject to water rights over part created by Transfer 71609

This is an Interim Certificate of Title but has by effluxion of time become "conclusive" as defined by Section 2 of the Land Transfer (Hawkes Bay) Act 1952 as to all matters except the description and delineation of the land

694392.5 Forestry Right pursuant to the Forestry Rights Registration Act 1983 to Angus John Gordon and Dinah Annette Gordon Term commencing on the 1.7.1999 and expiring on the 30.6.2030 - 21.10.1999 at 3.20 pm

5861467.1 Partial surrender of the right of way, water and grazing rights created by Conveyance 66287 - 9.1.2004 at 9:00 am

5861467.3 Variation of the conditions of the easement created by Conveyance 66287 - 9.1.2004 at 9:00 am


Subject to a right to take, convey and lead water and lead and convey electricity, telecommunications and computer media over part Lot 3 Deeds Plan 915 created by Transfer 5861467.4 - 9.1.2004 at 9:00 am

6687611.1 Compensation Certificate pursuant to Section 19 Public Works Act 1981 - 13.12.2005 at 9:00 am

8690273.1 Forest Sink Covenant pursuant to Section 67Y Forsts Act 1949 - 4.2.2011 at 7:00 am

8897146.4 Notification that a building consent issued pursuant to Section 72 Building Act 2004 identifies inundation as a natural hazard - 26.10.2011 at 7:00 am

9598239.4 Mortgage to ANZ Bank New Zealand Limited - 13.12.2013 at 7:43 am





Office Use			
Previous Consent No.			
Charge No.			
Client No.			
Consent No.			

## Form 'B' – Assessments of Environmental Effects Application for Activities in the Coastal Environment

Applicant Name : <u>Hastings District Council</u> (from form A, Q1.4)

- 1. Details of the Changes of Conditions Requested or NA New consent ☑ (move to Q 2)
- 1.1 What is the number of the consent you wish to change? Not applicable
- 1.2 Attach a copy of the consent, with annotations showing the changes you are requesting, or state specifically the changes you wish to make below.

Condition #	Change Requested				

Now go through the form and confirm the details of your proposed activity, as some will change as a result of your application to change the conditions

#### 2.10 **Construction timetable**

Proposed start date \_\_\_\_\_ Proposed completion date \_\_\_\_\_

Comment:

Proposed to commence construction as soon as possible. Construction of the new revetment is expected to take approximately four months.

#### 2.11 Describe the materials to be used.

Refer to the description of the proposed activities in the attached Assessment of Environmental Effects report attached to the application.

2.12 What is the area of the structure/ excavation / disturbance? \_\_\_\_\_\_\_ square metres

Design Plans (ie. design specifications) attached 🔽

2.13 **Site plan.** Provide a map of the proposed site that clearly shows the location of the CMA, coastline, footprint of proposed structure, property boundaries and any other significant features. Please label it clearly, and ensure it has a scale.

Site plan attached 🗹

#### **3** Assessment of Environmental Effects

3.1 Please refer to the relevant guidance note and then write your AEE in the space provided below. As noted in the guidance note, if you need to attach additional information, please feel free to do so.

Refer to the Assessment of Environmental Effects report attached.

		-		
	 -		······································	_
<u></u>	 · _	_		
				<u>-</u>
				_
	 	-		
	 <u> </u>			
·	 			

.

A design plan and site plan (Q's 2.12 & 2.13)	2	<b>v</b>
Your deposit		•
Administration Form A		